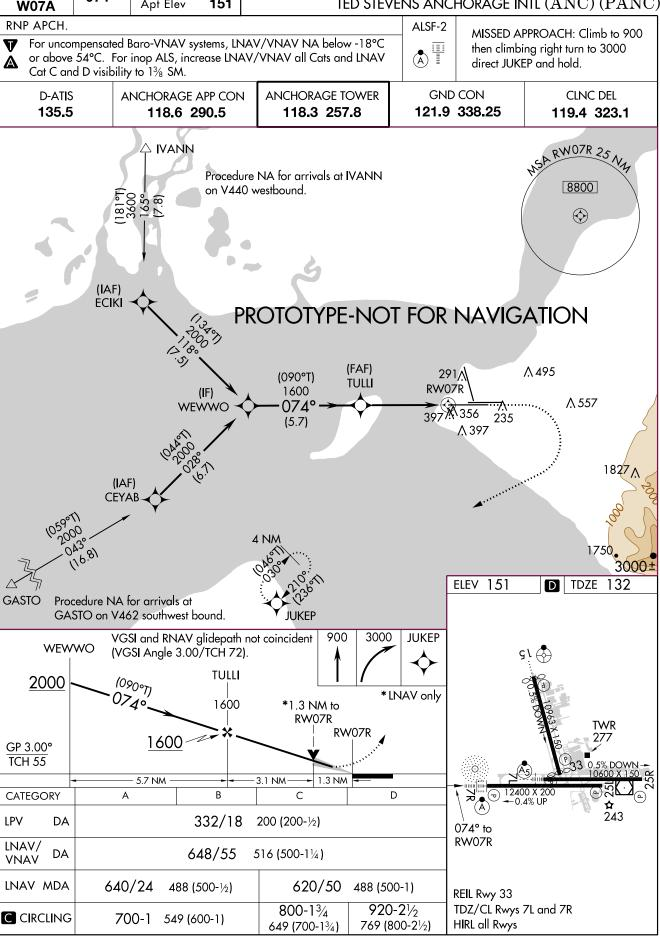
								1		
Flight Procedure Tracking Form		Form	Action:		Task Type:	Date Open:	Date Open:			Request #:
riight Procedure Tracking Form			FLIGHT CHECK		IAP	05/04/2017		2015121713110301007		20151217131103
Procedure: RNAV (GPS) Y RWY 7R AMDT 5							Reimbursable #:			
City: ANCHORAGE ST: A			AK GPS #:			<b>Estimated Chart Date</b>		e <b>:</b>	10/10/2019	FICO #:
Fac ID: N/	'A					Specialist:	TAYLOR G	SIBSON		
Procedure Review										
	Rec'd		Rel'd		Full Name		Comments			
Lead:	03/12/2019		07/02/2019		CHRIS MCCARTHY					QUALITY.
QA:	07/02/2019									26
Liaison:										CHECKE
Procedure Comments: ENROUTE-NON Remark Type: INFORMATION										
PENDING AIRPORT DATA USED.										
HARD DATE DUE TO AMENDMENTS COINCIDING WITH 15/33 RWY EXTENSION.										
CONTACT DAVE DANNER 405-954-5077										

VN8200-6 (05/26/2005) Data as of: 07/16/2019 08:49:22 AM

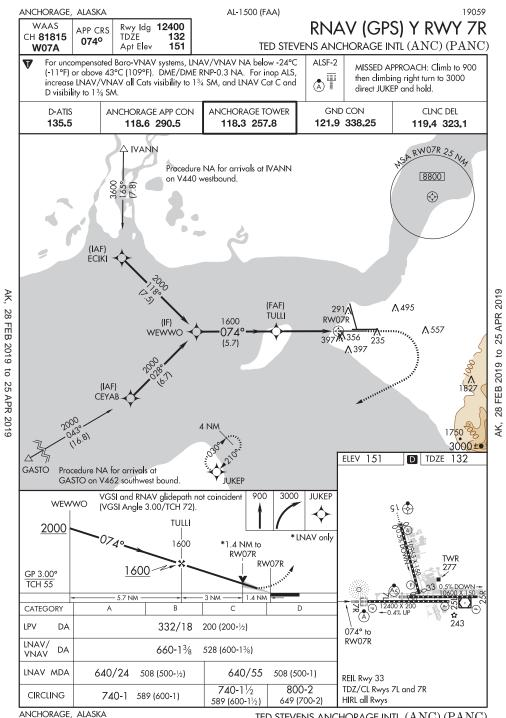
WAAS Rwy Idg **12400** APP CRS CH 81815 TDŹE 132 074° Apt Elev 151 **W07A** 

# RNAV (GPS) Y RWY 7R

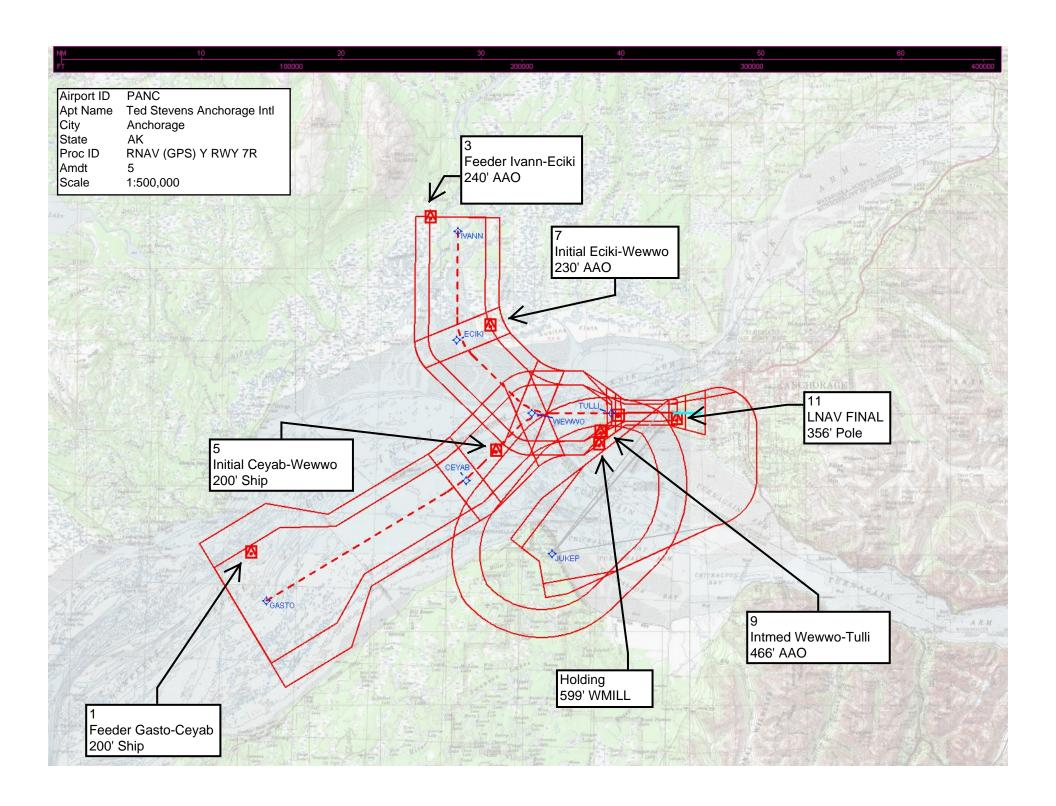
TED STEVENS ANCHORAGE INTL (ANC) (PANC)

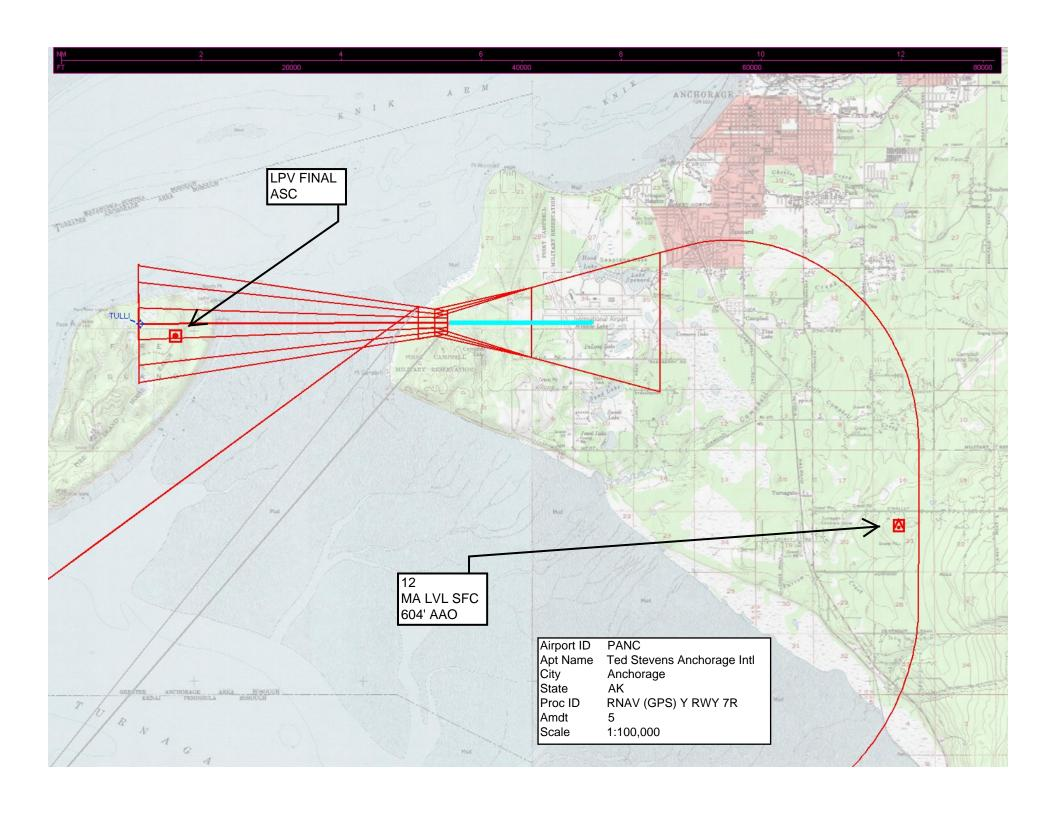


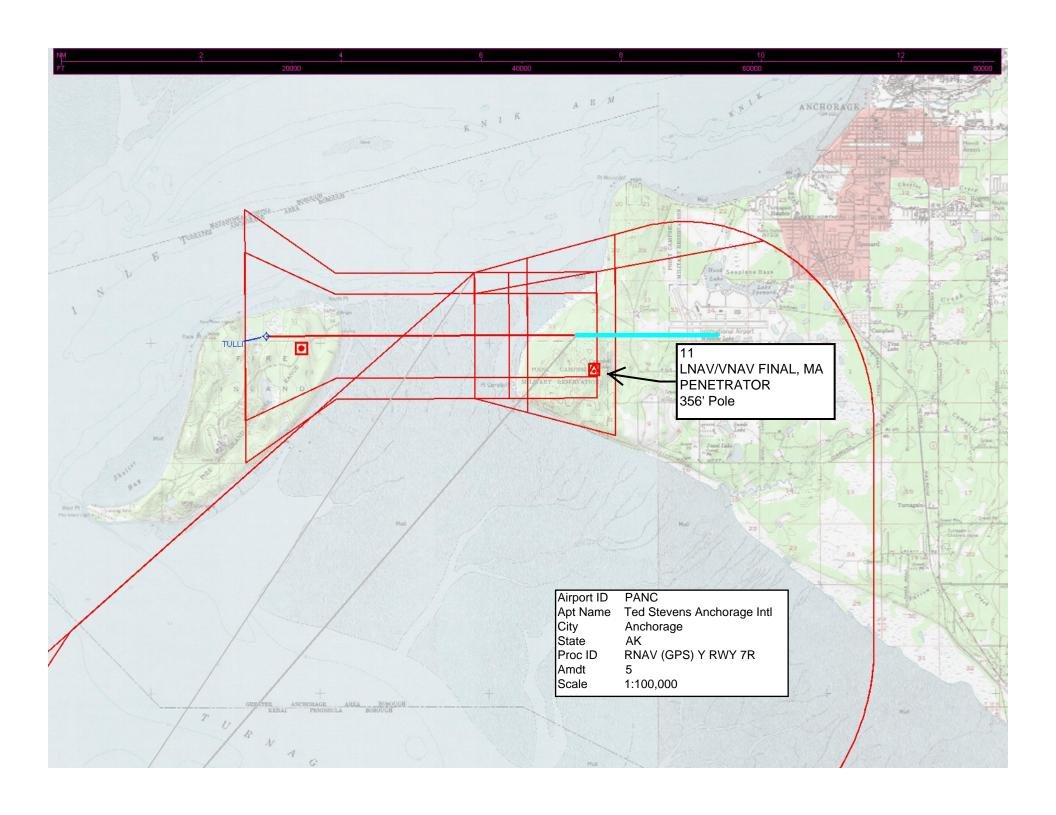


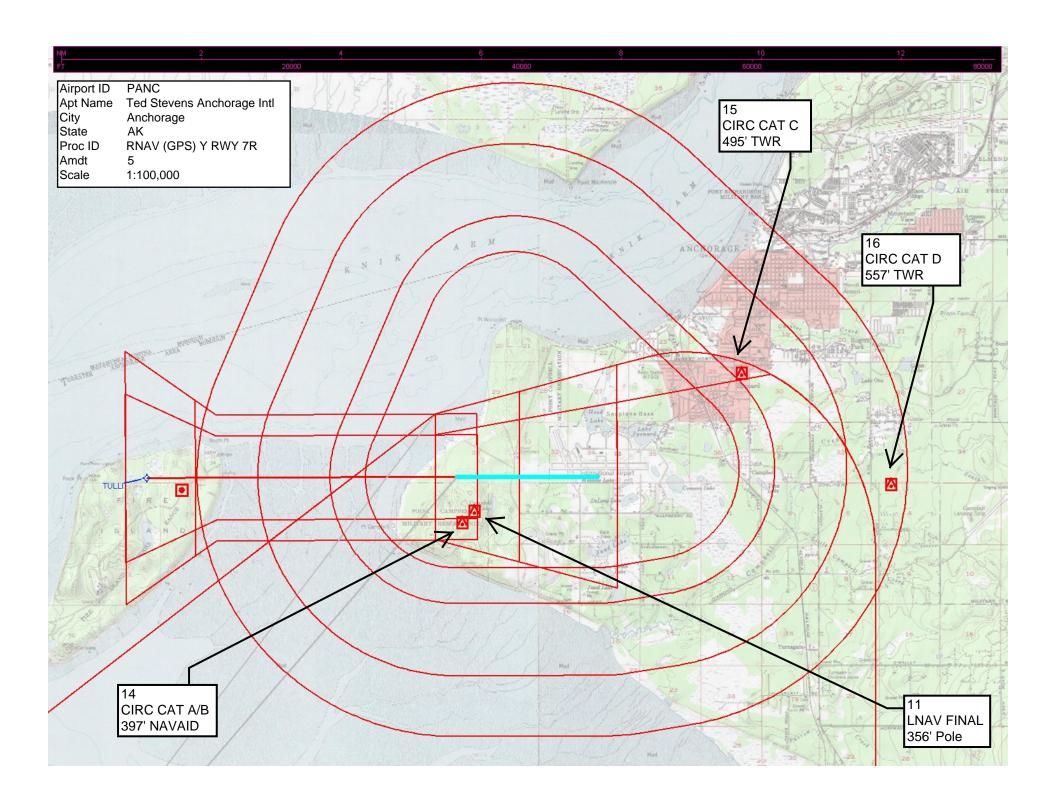


ANCHORAGE, ALASKA Amdt 4D 01FEB18









# Federal Aviation Administration Categorical Exclusion Declaration

Date: 02/25/2019

IFP: Christiansen, Kyle (kyle.r.christiansen@faa.gov)

Airport Contact: N/A

Request ID: PANC\_190207\_47 Single or Multiple Procedure:

Multiple

Procedure Name(s):

ILS RWY 15, RNAV (GPS) RWY 15

RNAV (RNP) RWY 33

ILS or LOC RWY 07L, ILS RWY 07L (SA CAT I & II), RNAV (GPS) RWY 07L

ILS or LOC RWY 07R, ILS RWY 07R (SA CAT I), ILS RWY 07R (CAT II & III), RNAV (RNP) Z RWY 07R, RNAV (GPS) Y RWY 07R

ANCHORAGE SID, TURNAGAIN SID, ANCHORAGE Textual Departure

### **Procedure Request Description:**

Runway 15 threshold relocation and Runway 33 displaced threshold relocation require procedure amendments. Other minor changes also included in attached documentation.

#### **Declaration of Exclusion:**

The FAA has reviewed the above referenced proposed action and it has been determined, by the undersigned, to be categorically excluded from further environmental documentation according to FAA Order 1050.1, "Environmental Impacts: Policies and Procedures." The implementation of this action will not result in any extraordinary circumstances in accordance with FAA Order 1050.1.

#### **Basis for this Determination:**

This review was conducted in accordance with policies and procedures in Department of Transportation Order 5610.1, "Procedures for Considering Environmental Impacts" and FAA Order 1050.1.

## The applicable Categorical Exclusions are:

5-6.5.i: Establishment of new or revised air traffic control procedures conducted at 3,000 feet or more above ground level (AGL); procedures conducted below 3,000 feet AGL that do not cause traffic to be routinely routed over noise sensitive areas; modifications to currently approved procedures conducted below 3,000 feet AGL that do not significantly increase noise over noise sensitive areas; and increases in minimum altitudes and landing minima. For modifications to air traffic procedures at or above 3,000 feet AGL, the Noise Screening Tool (NST) or other FAA-approved environmental screening methodology should be applied. (ATO, AVS)

5-6.5.j: Implementation of procedures to respond to emergency air or ground safety needs, accidents, or natural events with no reasonably foreseeable long-term adverse impacts. (ATO)
5-6.5.k: Publication of existing air traffic control procedures that do not essentially change existing tracks, create new tracks, change altitude, or change concentration of aircraft on these tracks. (ATO, AVS)
The above flight procedure has been developed within the accepted parameters.
Signed by: Katherin Matolcsy, Leidos, NISC III Contract Support Signed for: Augustin Moses, Environmental Protection Specialist, WSC/OSG